

Using Satellite Imagery to estimate
Vegetation loss in Mangroves Due
to Hurricane Maria and Assess
Recovery of Mangroves in SW and
NE Puerto Rico

Jahnelle How e¹²³, Ph.D. candidate, Cohort 1 Prof. Hari Pant²³ Dr. Shakila Merchant²



What are Mangroves + Why are they important?

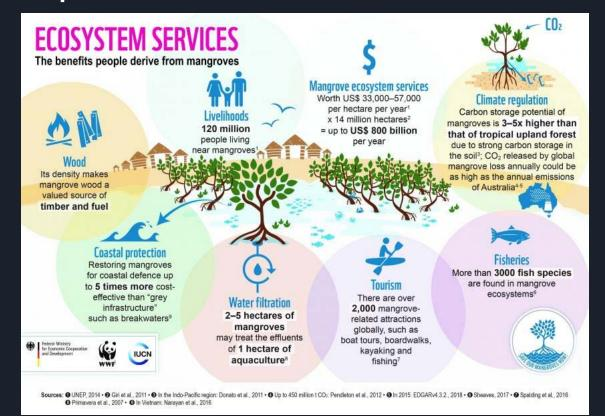
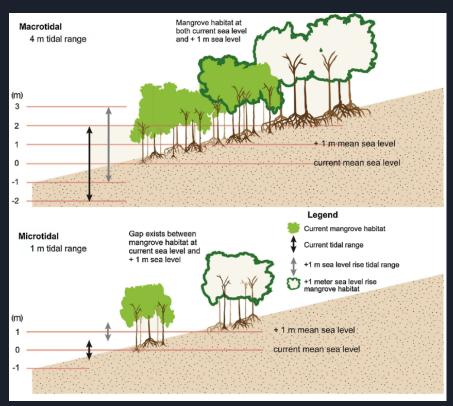


Photo credit: IUCN

What are the threats to mangroves?

- ❖ Climate change → Sea Level
 Rise
- Sea Level Rise affect burial of blue carbon differently in each wetland
 - Mangroves role in this process
- Natural Disasters Hurricanes
- Anthropogenic Activities

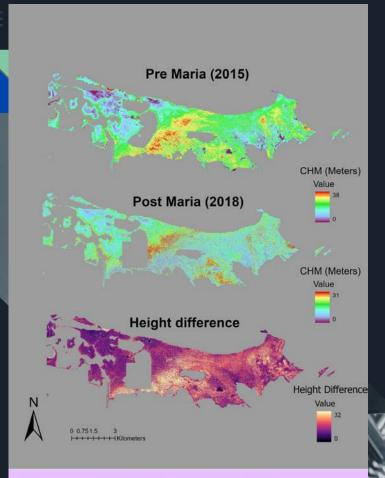


Hurricane Maria and the devastation to Mangroves

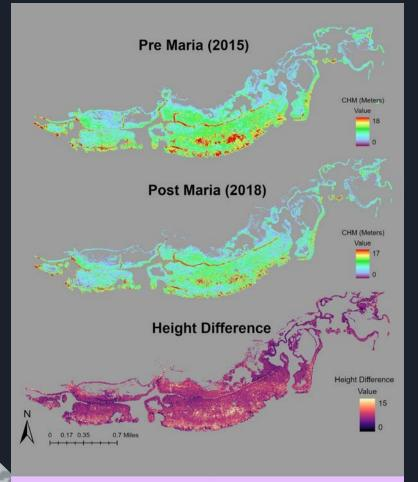


San Juan WSR-88D radar image of Hurricane Maria at 0950 UTC 20 September, just before landfall in Puerto Rico, showing the more dominant outer eyewall. This was the last image from the radar before it was destroyed. Source: NOAA NWS





Canopy Height of P.R. Mangroves



Canopy Height of P.R. Mangroves

Data Download and GIS Analysis

- Data download
 - > NOAA DAV
 - Digital coast data
 access viewer for data
 sets pre and post
 maria 2010-present
- Arc Gis
 - ➤ Satellite Imagery
 - NDVI



Calculating the Vegetation Indices

References

IPCC (2013). Coastal Wetlands. In: 2013 Supplement to the 2006 IPCC guidelines for National Greenhouse Gas Inventories (eds. Alongi, D, Karim, A, Kennedy, H, Chen, G, Chmura, G, Crooks, S et al.).

Macreadie, P.I., Anton, A., Raven, J.A. *et al.* The future of Blue Carbon science. *Nat Commun* 10, 3998 (2019). https://doi.org/10.1038/s41467-019-11693-w

Nagelkerken, I., et al. (2000) Importance of Mangroves, Seagrass Beds and the Shallow Coral Reef as a Nursery for Important Coral Reef Fishes, Using a Visual Census Technique. Estuarine, Coastal and Shelf Science 51, 31-44.

References

Chmura, G.L., Anisfeld, S.C., Cahoon, D.R. & Lynch, J.C. (2003). Global carbon sequestration in tidal, saline wetland soils. Global biogeochemical cycles, 17, Article 11.

Duarte, C.M., Middelburg, J.J. & Caraco, N. (2005). Major role of marine vegetation on the oceanic carbon cycle. Biogeosciences, 2, 1–8.

Gedan, K.B., Altieri, A.H. & Bertness, M.D. (2011). Uncertain future of New England salt marshes. Marine Ecology Progress Series, 434, 229–237.